EMERGENCY ACTION PLAN EAST AND WEST ASH PONDS WAUKEGAN STATION NOVEMBER 2022

This Emergency Action Plan (EAP) has been prepared pursuant to Title 40 of the Code of Federal Regulations (40 CFR) Part 257, Subpart D, §257.73(a)(3) for the East and West Ash Ponds at the Midwest Generation, LLC (MWG) Waukegan Station (Station) in Waukegan, Illinois. This November 2022 update of the initial EAP has been revised to comply with 35 Illinois Administrative Code (35 IAC) Part 845, Subpart E, §845.520(b)(3) by revising the code references, and includes an updated contact list provided as Table 5. The EAP is presented as follows:

- **Section 1.0:** Definition of the events or circumstances involving the CCR unit(s) that represent a safety emergency, along with a description of the procedures that will be followed to detect a safety emergency in a timely manner;
- **Section 2.0:** Definition of the responsible persons, their respective responsibilities, and notification procedures in the event of a safety emergency involving the CCR unit(s);
- **Section 3.0:** Contact information of emergency responders;
- **Section 4.0:** Provide site maps which delineate the downstream areas which would be affected in the event of an East and West Ash Ponds failure and a physical description of the CCR Units;
- **Section 5.0:** Include provisions for an annual face-to-face meeting or exercise between representatives of Waukegan Station, and local emergency responders; and
- **Section 6.0:** The owner or operator of the CCR unit(s) must obtain a certification from a qualified professional engineer stating that the written EAP, and any subsequent amendment of the EAP, meets the requirements of paragraph (a)(3) of this section.



1.0 DEFINITION OF THE EVENTS THAT REPRESENT A SAFETY EMERGENCY

The following tables define the events and/or circumstances involving the East and West Ash Ponds that represent a safety emergency, along with a description of the procedures that will be followed to detect a safety emergency in a timely manner.

The information provided in Tables 1 through 4 provides a listing of problems which may occur at the East and West Ash Ponds, how to make a rapid evaluation of the problem, and what action should be taken in response to the problem. This section presents only generalized information to aid in first response to a given problem. Suspected problems should be reported as soon as possible, as discussed in Section 2.0, and assistance from a qualified engineer should be obtained if necessary.

The problems outlined in this Section are related to above grade, earthen type embankment dams similar in construction to the East and West Ash Ponds. The problems discussed herein include:

- Table 1: Seepage;
- Table 2: Sliding;
- Table 3: Cracking; and
- Table 4: Animal Burrows and Holes.

For each problem, the indicators are discussed followed by evaluation techniques and then by action items for each problem.

Table 1: East and West Ash Ponds Event Definition, Evaluation and Action: Seepage

Definition	Evaluation	Action
1A: Wet area on downstream embankment slope or other area downstream of the embankment, with very little or no surface water or very minor seeps.	1B: Condition may be caused by infiltration of rainwater, which is not serious; or may be the start of a serious seepage problem, which would be indicated by a quick change to one of the conditions below.	1C: No immediate action required. Note the location for future comparison.
2A: Same wet area as above, with moderate seeps of clear or relatively clear water and the rate of flow not increasing.	2B: Measure the flow periodically and note changes in clarity.	2C: No immediate action required. Note the location, flow rate, and clarity for future comparison. During reservoir flood stages, the seepage area should be watched for changes.
3A: Same wet area as above, with moderate seeps of clear or relatively clear water and rate of flow increasing.	3B: Measure the flow periodically and note changes in clarity. Inspect downstream area for new seeps.	3C: Contact a qualified engineer (see Table 5) for immediate inspection. Observe the condition constantly for further changes in flow rate or clarity, unless notified otherwise by the engineer.
4A: Piping (seepage with the removal of materials from the foundation or embankment), moderate to active flows of cloudy to muddy water.	4B: If the water is cloudy to muddy, and the rate of flow is increasing, this condition could lead to failure of the dam. If, along the piping, there is an upstream swirl (whirlpool) caused by water entering through the abutments of embankment, failure is imminent.	4C: Immediate action is necessary. Notify the appropriate agencies (see Table 5).
5A: Boils (soil particles deposited around a water exit forming a cone, varying from a few inches in diameter spaced 2 to 3 feet apart to isolated locations several feet in diameter in the floodplain downstream of the dam) may show the types of flow as noted above.	5B: Evaluation of the problem is the same as noted above for the various flow conditions, i.e., clear and constant, clear and increasing, and cloudy or muddy and increasing.	5C: Actions to be taken are essentially the same as those noted above.

Table 2: East and West Ash Ponds Event Definition, Evaluation and Action: Sliding

Indicator	Evaluation	Action
1A: Movement of a portion of the embankment, either the upstream or downstream slope, toward the toe of the dam.	1B: Various degrees of severity of a slide require different responses. The first condition is that the slide does not pass through the crest and does not extend into the embankment for more than 5 feet., measured perpendicular to the slope.	1C: For this condition, a qualified engineer (see Table 5) should be consulted before repairs are initiated to determine the cause of the slide and to recommend modifications to prevent future slides. The downstream side of the dam should be watched for the emergence of water, either through the slide or opposite the slide. If water is noted discharging, the area should be treated as a seepage location and monitored as noted above.
2A: Slide passes is the second condition.	2B: In this condition, the slide passes through the crest and that the reservoir elevation is more than 10 feet below the lowered crest.	2C: Use the same actions as noted above, and notify the appropriate MWG personnel (see Table 5) of the situation so they may be prepared to act if the condition worsens.
3A: Slide passes is also the third condition.	3B: In this condition, the slide passes through the crest and that the reservoir elevation is less than 10 feet below the lowered crest.	3C: This condition is critical, and failure of the dam should be considered imminent. Notify the appropriate agencies (see Table 5).

Table 3: East and West Ash Ponds Event Definition, Evaluation and Action: Cracking

Indicator	Evaluation	Action
	1B: Some cracking of the surface soils may occur when they become dry. This cracking is to be expected, and no further action is required.	1C: No further action is required.
	2B: Monitor the crack for future changes, and contact a qualified engineer for assistance in the evaluation of the crack and recommended repairs.	
settlement or the loss of support below the crack.	3B: Monitor the crack for future changes, and contact a qualified engineer for assistance in the evaluation of the crack and recommended repairs.	

Table 4: East and West Ash Ponds Event Definition, Evaluation and Action: Animal Burrows and Holes

Indicator	Evaluation	Action
	embankment, the situation is usually not serious. Some animal holes will have soil pushed out	<u> </u>

2.0 RESPONSIBLE PERSONS, RESPECTIVE RESPONSIBILITIES AND NOTIFICATION PROCEDURES

The EAP must be implemented once events or circumstances involving the CCR unit that represent a safety emergency are detected, including conditions identified during periodic structural stability assessments, annual inspections, and inspections by a qualified person. The following sections define responsible persons, their respective responsibilities, and notification procedures in the event of a safety emergency involving the Ponds. Contact information is provided in Table 5, attached.

2.1 <u>Responsible Persons and Responsibilities</u>

Appropriate parties will be notified based on the nature and severity of the incident as determined by the Station environmental specialist. If failure is imminent or has occurred, notification and mitigation procedures are a top priority, particularly for a potentially hazardous situation. The Station environmental specialist, in conjunction with the Station director, is responsible for this determination.

2.2 <u>Notification Sequence</u>

The following notification procedures shall be used by employees in the event of a safety emergency with the East and West Ash Ponds.

- (1) Notify the operations supervisor and environmental specialist, or alternate.
- (2) If unsafe conditions exist, the employee should evacuate the area.
- (3) Only the environmental specialist or designated alternate shall have any official communication with non-employees or regulatory agencies, and only the communications director shall have any contact with the media.

The environmental specialist or designated alternate should follow these procedures in the event of a safety emergency involving the East and West Ash Ponds:

- (1) Organize appropriately trained Station personnel and/or other employees or contractors as necessary to assist with the safety emergency.
- (2) After consultation with appropriately trained Station personnel, contact the proper civil authorities (e.g., fire, police, etc.) if necessary. Notify the appropriate agencies where there has been a reportable release of material(s) into the environment. See Table 5, attached for contact information. Notify MWG Corporate via the Intelex online notification system within twenty-four hours in the event of a reportable release. A reportable release is a Material Release defined as a spill or leak that materialized in the waterway. A Non-Material Release is a spill or leak that did not come into contact with the waterway.
- (3) Be prepared to evacuate the potential inundation areas at any time during the safety emergency response.
- (4) If the emergency is beyond the Facility's response capabilities, contact one or more emergency response contractors as necessary.
- (5) Corrective actions should only be performed by properly trained individuals.

2.3 <u>Emergency Responders Contact Information</u>

Contact information for emergency responders, contractors and consultants are provided in Table 5, attached. The Station environmental specialist or alternate will determine who to notify, including any affected residents and/or businesses, in the case of an imminent or actual CCR surface impoundment dam failure. The Station environmental specialist or alternate will ensure proper notifications are made.

Appropriate contractors will be utilized to assist the Station environmental specialist or alternate with mitigated actions being undertaken in order to minimize the impact of an event that has occurred.

3.0 SITE MAP AND A SITE MAP DELINEATING THE DOWNSTREAM AREA

The following section provides a physical description of the East and West Ash Ponds. A site vicinity map is provided as Figure 1, attached. Drawings depicting the locations of, and the downstream areas affected by, a potential failure of East and West Ash Ponds were prepared by Geosyntec in October 16, 2016 and are provided in Attachment A.

3.1 <u>Basin Locations and Descriptions</u>

The East and West Ash Ponds are located in the southeastern portion of Waukegan Station (see Figure 1). The Ponds are south of the Power Block Building and Coal Pile.

From our observations and review of construction and engineering documentation provided by MWG, the Ponds are formed by embankments to the south, east and west with abroad at grade fill areas to the west. An earthen berm is located west of the West Ash Basin, which diverts storm water from areas west of the Ponds toward the south. Due to the topographic constraints, run-on to the Ponds is generally limited to the embankment crests. Physical characteristics of the East and West Ash Ponds are provided in Table 6, below.

Estimated Capacity (acre-feet)113.7138.5Estimated Maximum Basin Depth (feet)14.517.5Elevation - Maximum Crest (feet msl.)603603

Table 6: Basin Characteristics

3.2 Delineation of Downstream Areas

The potential impacts from failure of the East and West Ash Ponds were evaluated and reported by Geosyntec in the Hazard Potential Classification Assessment (HPCA), dated October 2016. A copy of the HPCA is contained on the CCR Rule Compliance Data and Information website (http://www.nrg.com/legal/coal-combustion-residuals/).

Results of the HPCA indicate that both the East and West Ash Ponds are classified as significant hazard potential CCR surface impoundments. The evaluation reports the East and West Ponds are

CEC Project 302-771

classified as significant hazard potential surface impoundments because their failure would not results in probable loss of life, but could result in impacts to Lake Michigan, creating potential economic loss and environmental damage. Occupied buildings affected as a result of an embankment failure are considered in a low danger zone which corresponds to zero lives in serious danger from a release. Inundation maps are provided in Appendix A.

4.0 ANNUAL FACE-TO-FACE MEETING

A face-to-face meeting or an exercise between representatives Waukegan Station and the local emergency responders shall be offered and, if accepted, held on an annual basis. The purpose of the annual meeting is to review the EAP to assure that contacts, addresses, telephone numbers, etc. are current. The annual meeting will be held whether or not an incident occurred in the previous year. In the event an incident occurs, the annual meeting date may be moved up in order to discuss the incident closer to the date of occurrence. If no incidents have occurred, the annual meeting will be held to inform local emergency responders on the contents of the EAP and changes from the previous year. Documentation of the annual face to face meeting will be recorded and placed in the operating record for the Station.

The EAP requires modification whenever there is a change in conditions that would substantially affect the EAP in effect. Changes to the plan shall be made as appropriate, and a copy of the changes will be kept at the Station, with the revised EAP placed in the facility's operating record. The written EAP must be evaluated, at a minimum, every five years to ensure the information required is accurate.

5.0 LIMITATIONS AND CERTIFICATION

This emergency action plan was prepared to meet the requirements of both 35 IAC 845.520 and 40 CFR 257.73(a)(3) and was prepared under the direction of Mr. M. Dean Jones, P.E.

By affixing my seal to this, I do hereby certify to the best of my knowledge, information, and belief that the information contained in this report is true and correct. I further certify I am licensed to practice in the State of Illinois and that it is within my professional expertise to verify the correctness of the information. I am aware that there are significant penalties for submitting false information, including the possibility of fines and imprisonment.




Signature:

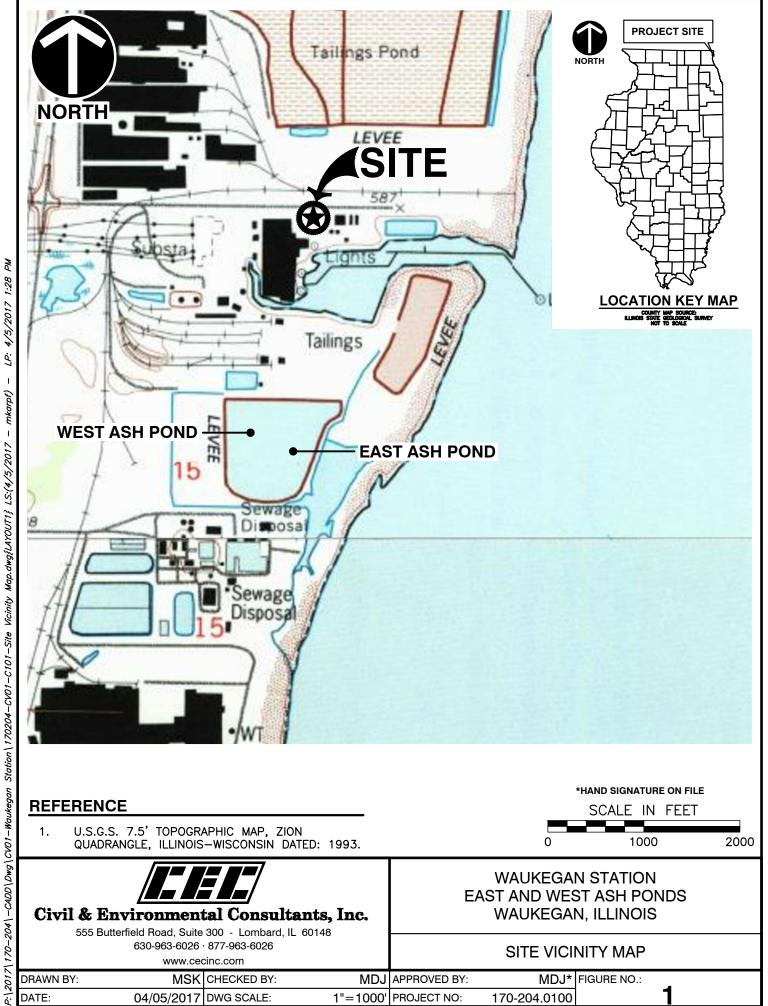
Name: M. Dean Jones, P.E.

Date of Certification: November 30, 2022

Illinois Professional Engineer No.: <u>062-051317</u>


Expiration Date: November 30, 2023





REFERENCE

U.S.G.S. 7.5' TOPOGRAPHIC MAP, ZION QUADRANGLE, ILLINOIS—WISCONSIN DATED: 1993.



Civil & Environmental Consultants, Inc.

555 Butterfield Road, Suite 300 - Lombard, IL 60148 630-963-6026 · 877-963-6026

www.cecinc.com

WAUKEGAN STATION EAST AND WEST ASH PONDS WAUKEGAN, ILLINOIS

SITE VICINITY MAP

	DRAWN BY:	MSK	CHECKED BY:	MDJ	APPROVED BY:	MDJ*	FIGURE NO.:	
٠	DATE:	04/05/2017	DWG SCALE:	1"=1000'	PROJECT NO:	170-204.0100	1	

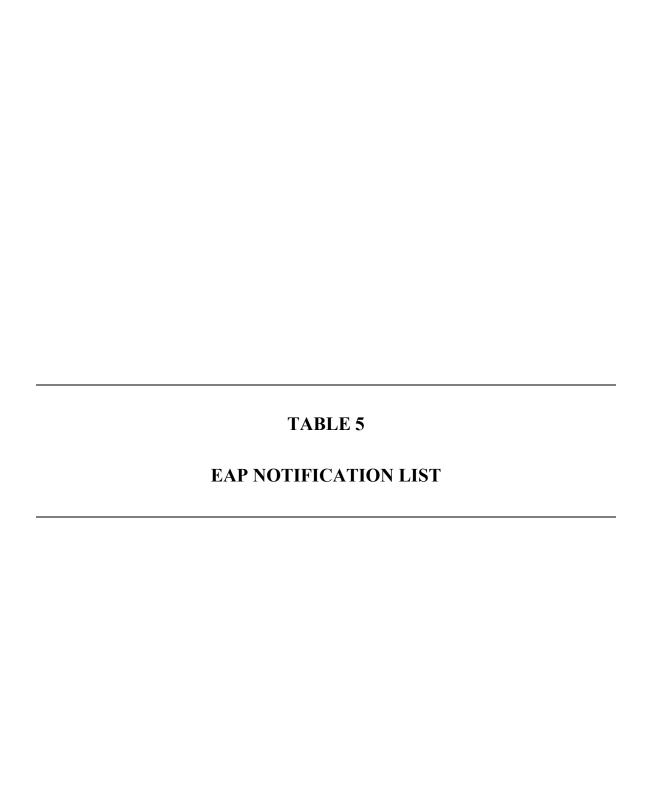


Table 5: Midwest Generation Waukegan Station CCR Surface Impoundment EAP Notification List

Emergency Coordinators

Plant Contacts:

Phone Number

Name	Title	Contact Info
Mr. Mark Wehling	Environmental Specialist	Office: 847-599-2201
Mr. Mark Wenning		Cell: 847-456-9631
Mr. Mike Brown	Operations Supervisor	Office: 847-599-7610
Wil. Wike Blowii		Cell: 847-456-8334
Mr. Chris Lux	Operations and Maintenance Manager	Office: 847-599-2243
IVIF. CHI'IS LUX		Cell: 847-456-4641
Mr. Phillip Rausch	Plant Manager	Office: 815-372-4512
Wif. Filling Kausch	Fiant Manager	Cell: 815-715-8532

Corporate Support:

Name	Title	Contact Info (Cell Phone #)
Ms. Sharene Shealey	Director, Environmental Policy PJM West	724-255-3220
Mr. Tony Shea	Director - Environmental Compliance	609-651-6478
Mr. David Schrader	Senior Manager Communications (point of public contact)	267-295-5768

Emergency Response Agencies:

Agency	Address	Contact Info
National Response Center (NRC)	NA 800-424-8802	
Illinois Department of Natural Resources, Office of	One Natural Resources Way, 2nd Floor	8:30AM-5:00PM
Water Resources	Springfield, Illinois 62702-1271	217-785-3334
Illinois Emergency Management Agency (IEMA)	110 East Adams Springfield, Illinois 62701	800-782-7860
Illinois Environmental Protection Agency (IEPA)	Bureau of Water 1021 North Grand Avenue East Springfield, Illinois 62794	217-782-3637
Lake County Emergency Management Agency	1303 North Milwaukee Avenue	Phone: 847-377-7100
Operations Center	Libertyville, Illinois 60048	24-Hour: 911
Lake County ETSB: Dispatches to Fire, Police and	1300 Gilmer Road	Emergency: 9-1-1
Emergency Medical services	Volo, Illinois 60073	Non-Emergency: 847-487-8163
Washers Dalies Description	1101 Belvidere Street	Emergency: 9-1-1
Waukegan Police Department	Waukegan, Illinois 60085	Non-Emergency: 847-360-9000
Wantanan Eine Danastraant	101 North West Street	Emergency: 9-1-1
Waukegan Fire Department	Waukegan, Illinois 60085	Non-Emergency: 847-249-5410

Environmental Response Contractors/Consultants:

Environmental Response Contractors/Consultants.			
Contractor/Consultant	Address	Contact Info	
Civil & Environmental Consultants, Inc.	1230 East Diehl Road · Suite 200 · Naperville, Illinois 60563	630-963-6026	
ISET Environmental - Project Manager - IR Bonnot	450 Sumac Road Wheeling, Illinois 60090	847-850-1056	
SET Environmental 24-hour Emergency Response		877-437-7455	

